


INTEGRATED RESILIENCY PLANNING CITY TO CITY COOPERATION ON EVALUATION OF FLOOD RISK AND CO-BENEFITS FROM MITIGATION MEASURES

RENE HOEIJMAKERS, EXECUTIVE DIRECTOR RAMBOLL WATER



BACKGROUND – CITY TO CITY AGREEMENT KNOWLEDGE SHARING ON INTEGRATED RESILIENCY PLANNING

- Copenhagen and New York City both impacted by extreme weather events causing flood damages of billions of USD
- Mutual interest in in-depth, bilateral knowledge sharing of best practices
- Copenhagen's experience from cloudburst management with focus on co-benefits and cost-benefit analysis
- New Yorks experience from storm surge management planning









BACKGROUND – CITY TO CITY AGREEMENT FRAMEWORK

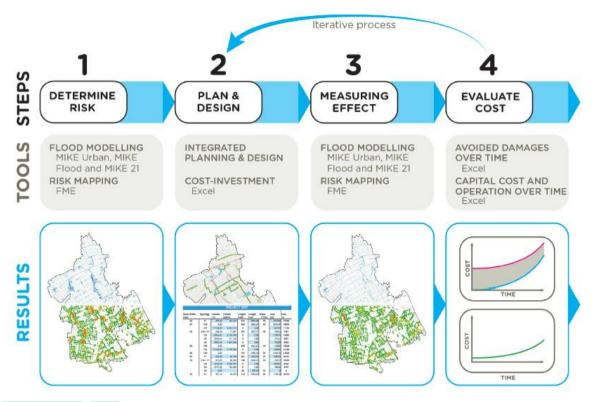
- 3 year program with city agencies from both sides and Danish experts
- Intention to prepare a cloudburst management plan for a main catchment in New York City
- Plan for implementation of pilot projects
- Methodology to be used on a city-wide scale in New York City
- Actual implementation





NYC – CLIMATE RESILIENCY STUDY APPROACH

- 4-step approach to cloudburst resiliency planning
 - An iterative process
- Cost analysis vs. Cost-Benefit Analysis

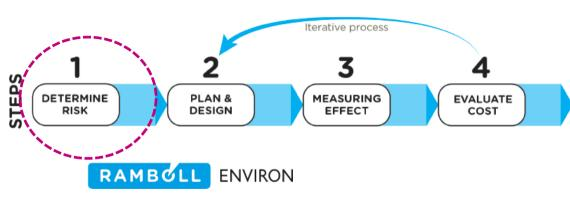


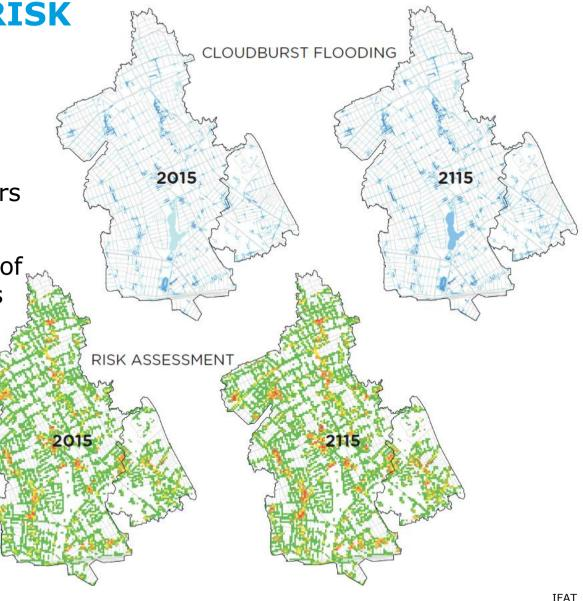




1. DETERMINING BASELINE RISK

- Fully dynamic hydraulic calculations in present and future climate
- Direct impacts based on insurance companies pay-outs, infrastructure owners etc.
- Indirect impacts from traffic delays, loss of revenue, health, decrease in investments
- Spatially distributed
- Calculate a baseline net-present value

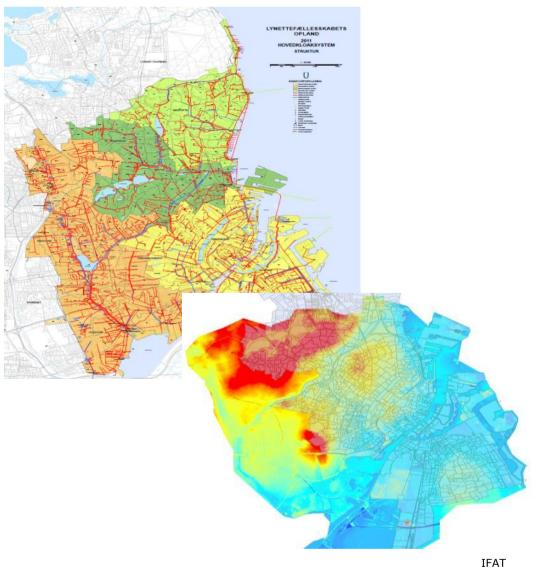




1. DETERMINING RISK – DETAILED HYDRAULIC MODELS

• 3 way coupled models with stormwater systems, urban rivers, lakes and digital elevation model

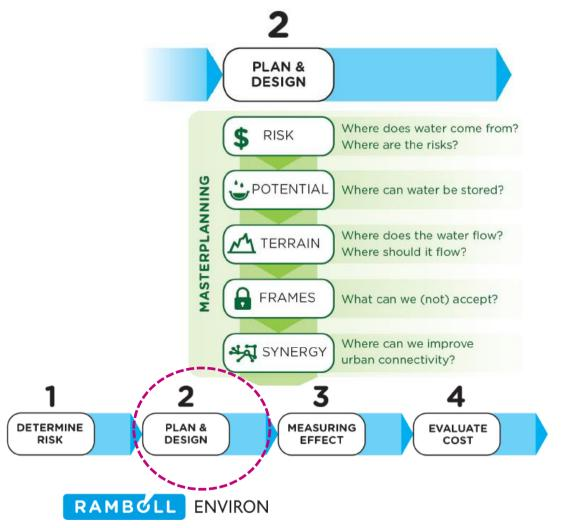




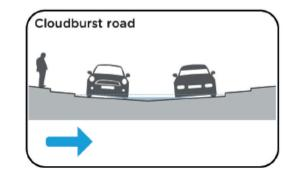


2. PLANNING AND DESIGN

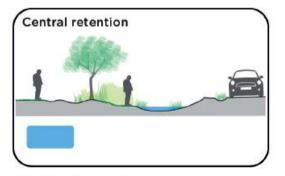
• Designing a masterplan with BGI Elements



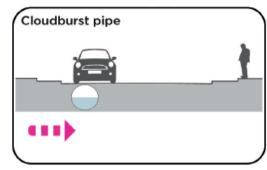
STEPS

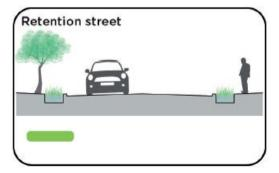


Used to convey water where the terrain is favourable

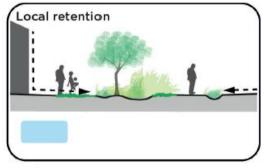


Used to retain water in a larger area connected to other BGI projects





Used to retain water where the terrain is favourable



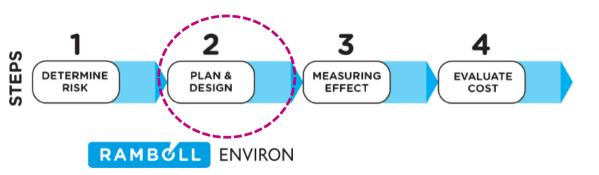
Used to retain water in larger areas from roofs and local surroundings

IFAT MUNICH - MAY 2018

Used to convey water where the terrain does not permit BGI projects

2. PLANNING AND DESIGN – BUILT EXAMPLES









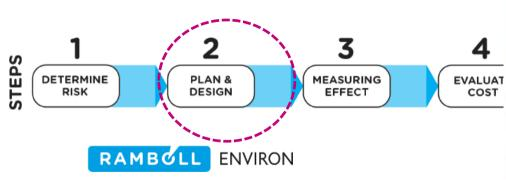
2. PLANNING AND DESIGN - WORKSHOPS

Initial analysis

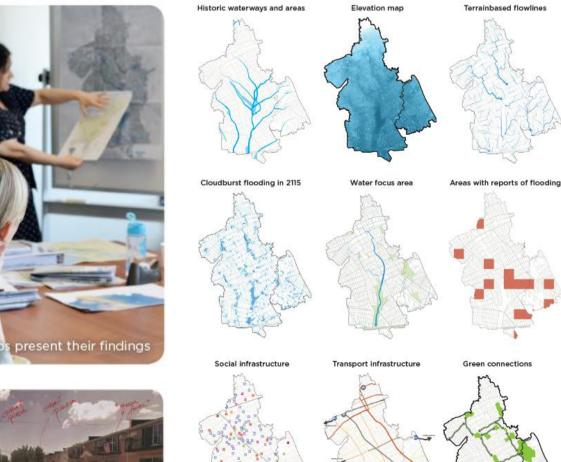
- Land-use data, visions and plans
- Terrain
- Infrastructure (transport and social)
- Green areas etc.
- Existing investment plans

Workshop I – Stakeholder engagement

- Local insight opps and challenges
- Vision statement





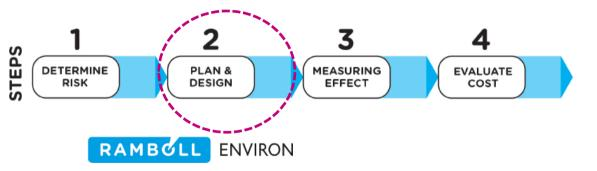


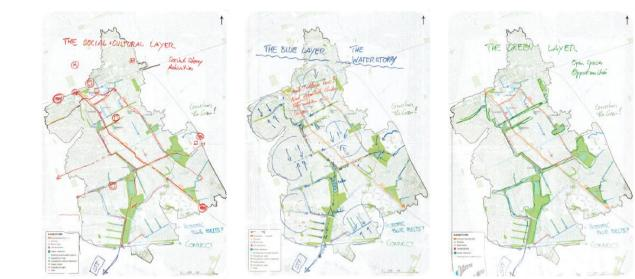
2. PLANNING AND DESIGN – DEVELOPING THE PLANS

- Detailed analysis
 - Flood modelling
 - GIS analysis
 - Risk mapping
 - Masterplan drafts
 - Key corridors identified



• Develop multi-disciplinary plans







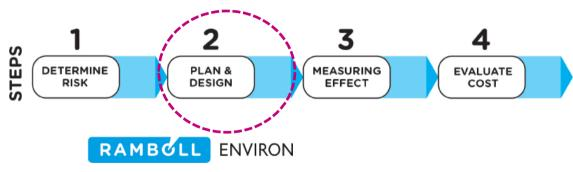



IFAT
Hand sketches illustrate potential in design roads
MUNICH - MAY 2018

IFAT MUNICH - MAY 2018

2. PLANNING AND DESIGN

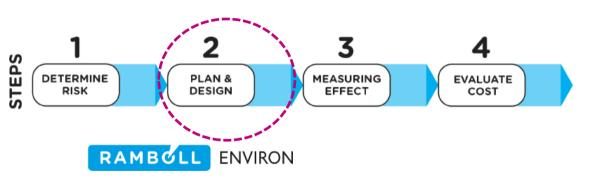
- Final cohesion
 - Final masterplan
 - Final pilot projects
- Workshop III Investment planning and priorities
 - Select pilots parks, roads, housing...
 - Metrics for priorities

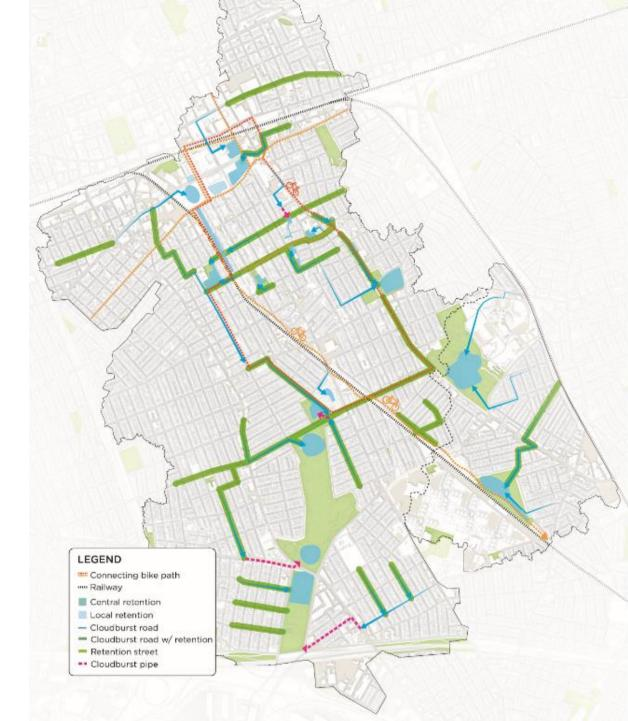




2. PLANNING AND DESIGN

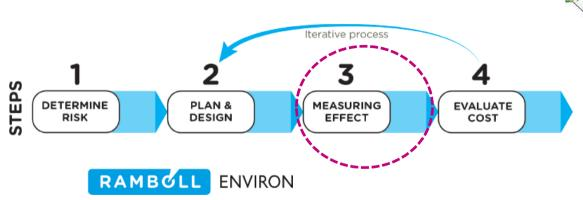
- Masterplan (68 projects)
 - 11 cloudburst roads
 - 16 cloudburst roads with retention
 - 15 retention streets
 - 4 cloudburst pipes
 - 18 central retention
 - 4 local retention

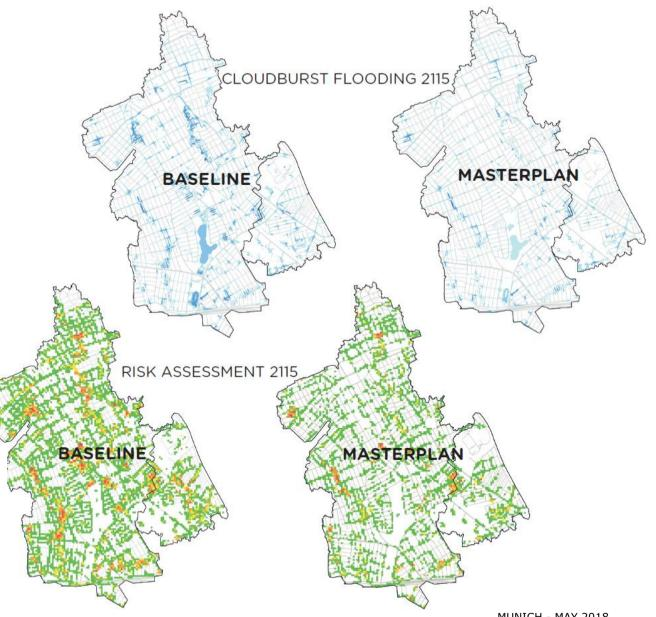




3. MEASURING EFFECT

- Considerable less flooding
- Considerable lower damage costs
- Introduction of additional green recreational areas
- Improved connectivity
- Budget synergies with NYCHA, DOT, Parks & Rec

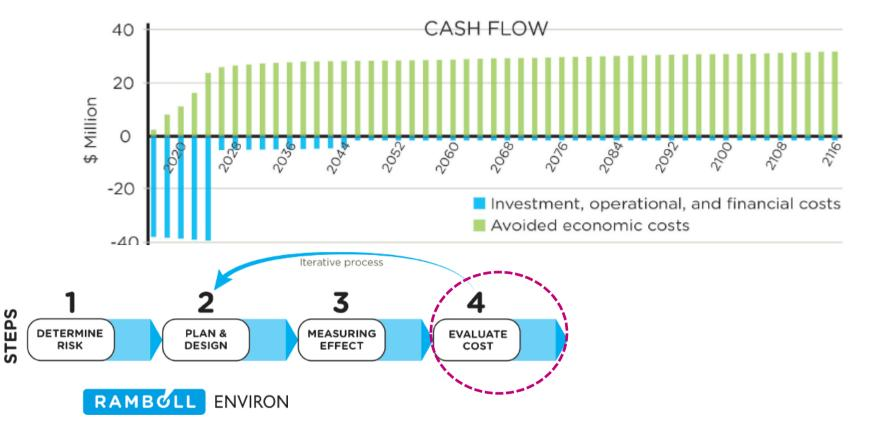




4. EVALUATING COSTS

- Capital investment: \$330 mill.
- Avoided risk costs: \$310 mill.
- Area will densify considerably avoided risk will increase

Net loss



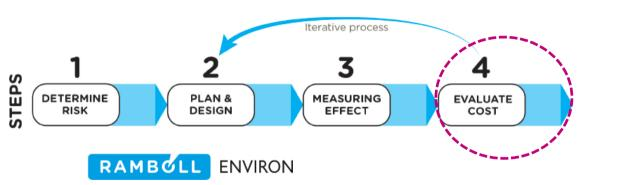


4. EVALUATING COSTS

- CBA
 - Property value
 - Environmental and social
 - Savings on sewer upgrades
 - Health benefits
- Avoided social and environmental costs and savings on sewer upgrades: \$290 mill.

benefits in the local area.

• Created social and environ. costs: \$3 mill.





Aesthetic value

COSTS AND BENEFITS

FROM MASTERPLAN TO PROJECT

South Jamaica Houses













NEXT STEPS

PLANS AND BASELINE

- Drainage master plan on city level
- Detailed hydraulic calculations

OPTIMUM LEVEL OF PROTECTION

- Risk mapping and overall protection scenarios
- CBA based optimum, balancing damages and cost

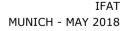
MASTERPLANS

- Preparation of multidisciplinary master plans
- Multi-criteria priotitization


RAMBOLL ENVIRON

INTEGRATED PLANNING

- DEP
- DOT
- NYCHA
- Parks & Rec
- Schools and local stakeholders











THANK YOU

Christian Nyerup Nielsen

Global Division Director, Climate Adaptation and Landscape

Ramboll Hannemanns Allé 53 DK-2300 Copenhagen S Denmark

Gerhard Hauber

Executive Partner, Ramboll Studio Dreiseitl

Ramboll Studio Dreiseitl Nussdorfer Strasse 9 88662 Überlingen Germany

